WEST SUSSEX COUNTY COUNCIL

((ARUN DISTRICT)(PARKING PLACES & TRAFFIC REGULATION)

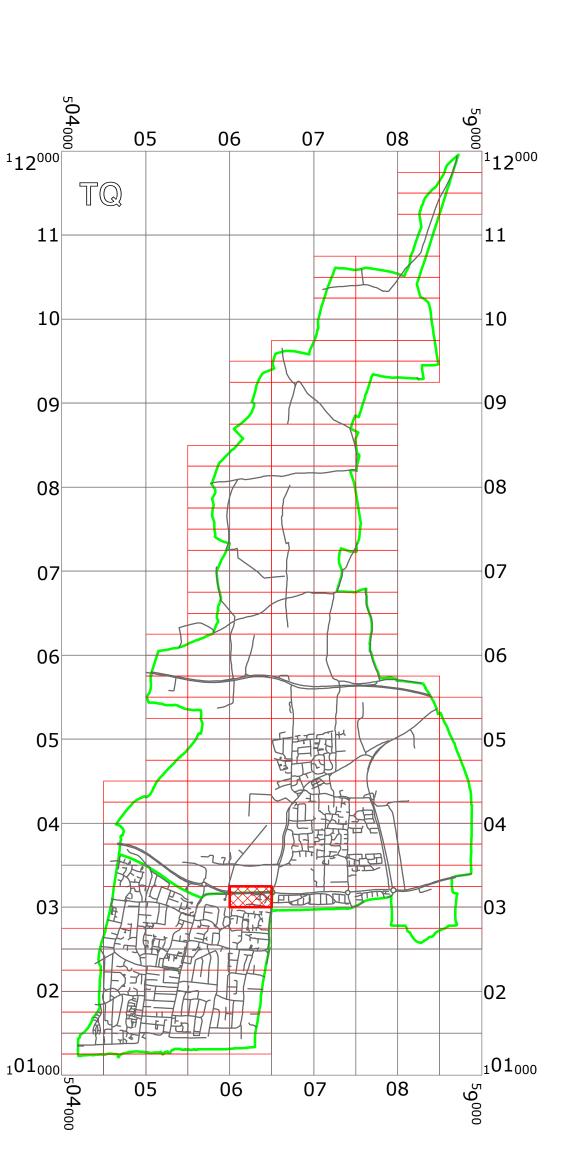
(CONSOLIDATION) ORDER 2010)

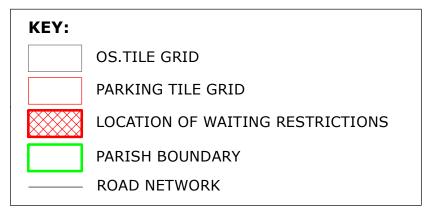
(RUSTINGTON: ANGMERING WAY AND THE LEAS AMENDMENT)

ORDER 2021



#### ANGMERING AND RUSTINGTON: LOCATION OF WAITING RESTRICTIONS







West Sussex County Council Highways & Transport The Grange Tower Street Chichester West Sussex PO19 1RH WEST SUSSEX COUNTY COUNCIL ((ARUN DISTRICT)(PARKING PLACES & TRAFFIC REGULATION) (CONSOLIDATION) ORDER 2010) (RUSTINGTON: ANGMERING WAY AND THE LEAS AMENDMENT) ORDER 2021

LOCATION OF WAITING RESTRICTIONS

wn Copyright reserved. | SCALE: 1:45000 | DATE: 05/04/2021

Ν

# WEST SUSSEX COUNTY COUNCIL ((ARUN DISTRICT) (PARKING PLACES & TRAFFIC REGULATION) (CONSOLIDATION) ORDER 2010)

## (RUSTINGTON: ANGMERING WAY AND THE LEAS AMENDMENT) ORDER 2021

West Sussex County Council in exercise of their powers under Sections 1 (1) 2 (1) and (2), 4 (2), 45, 46, 49 and 53 and Part IV of Schedule 9 of the Road Traffic Regulation Act 1984 ("the Act") as amended and of all other enabling powers and after consultation with the Chief Officer of Police in accordance with Part III of Schedule 9 to the Act hereby make the following Order:-

- 1. This Order shall come into operation on the Fifth day of April 2021 and may be cited as "West Sussex County Council ((Arun District) (Parking Places & Traffic Regulation) (Consolidation) Order 2010) (Rustington: Angmering Way and The Leas Amendment) Order 2020".
- 2. The "West Sussex County Council (Arun District) (Parking Places & Traffic Regulation) (Consolidation) Order 2010" is hereby amended by the replacement of the plan specified in the First Schedule to this Order, with the plan specified in the Second Schedule, attached hereto.

# FIRST SCHEDULE Plans to be Replaced

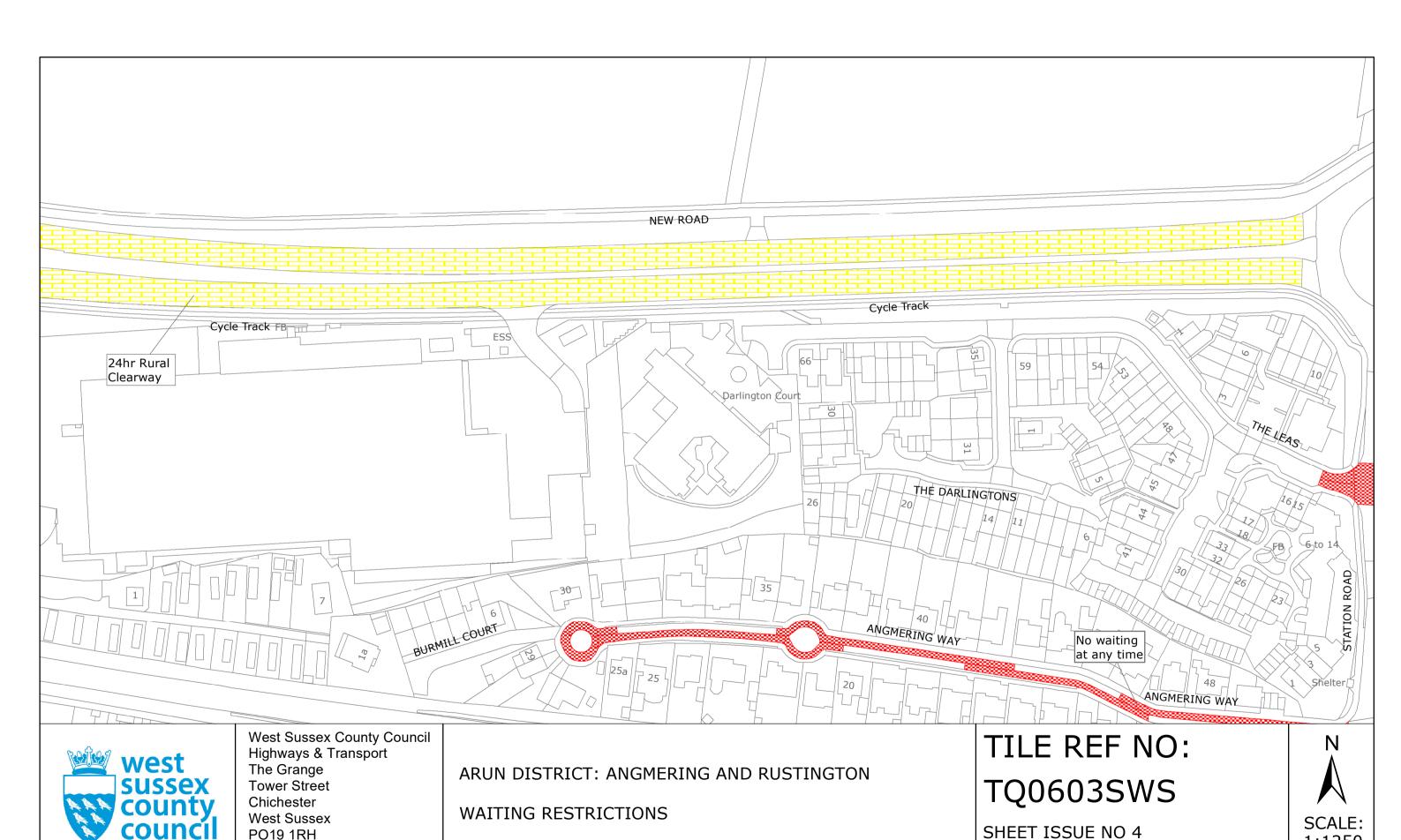
TQ0603SWS (Issue Number 3)

# SECOND SCHEDULE Replacement Plan

TQ0603SWS (Issue Number 4)

THE Common Seal of THE WEST SUSSEX COUNTY COUNCIL was hereto affixed the First day of April 2021

Authorised Signatory JEA1902-MM



Reproduced from or based upon 2021 Ordnance Survey mapping with permission of the Controller of HMSO (c) Crown Copyright reserved.

Unauthorised reproduction infringes Crown copyright and may lead to prosecution or civil proceedings West Sussex County Council Licence No. 100018485

1:1250

at A3 size

SHEET ACTIVE FROM - 05/04/2021